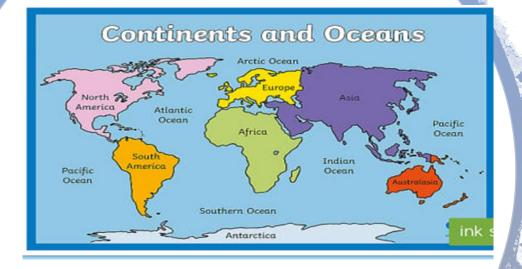
Optional Starter: Lets recap on our learning from the beginning of year 1. Where are you on the map? Do you know where you live?

Listen to the story 'Me on the Map'. Link- <u>Me</u> on the Map - Read Aloud - YouTube Complete your own me on the map! Ask a grown up to help you with this if you have forgotten. Worksheet for this on school website.



Geography Lesson 1: In today's lesson we are going to be learning about continents!

Ernest Shackleton the explorer.

Shackleton was a vey famous explorer. He explored a continent. He sailed on his ship. We will learn more about his story in the following weeks. Today we are going to learn about continents. See if you can guess which continent he explored...





In simple terms a continent a very very very large bit of land! There are 7 continents in the world. Every country is part of a continent. Our country is England and we are part of the continent Europe. Can you find us on this map?



Let's be just like Ernest Shackleton and explore the continents! Get your passports we are off to see what we can find! All aboard...whooooshhh!



In Antarctica you can explore...








In Africa you can explore...







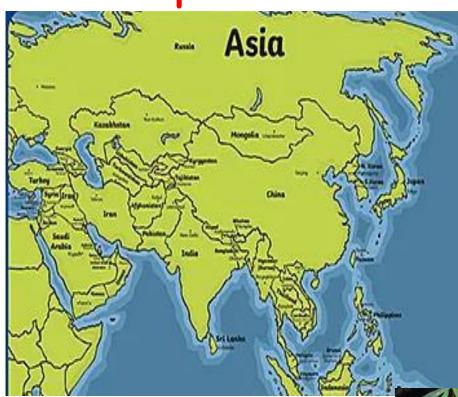





In Asia you can explore...













In Australia you can explore...



In Europe you can explore...








EUROPEAN COUNTRIES FLAGS







In North America you can explore...



In South America you can explore...





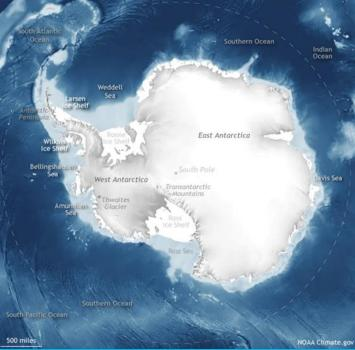








Ernest Shackleton explored... Antarctica! Did you guess correctly? How did you know?



Todays task: worksheet on school website. Get your work sheet ready! Can you label each continent by the clues on each? Good luck!